#### **INDEX OF SHEETS**

SHEET NO.	DESCRIPTION	NO. OF SHEETS
1	TITLE SHEET	1
2	SUMMARY OF ESTIMATED QUANTITIES	1
3	TYPICAL SECTIONS	1
4	CONSTRUCTION NOTES SHEET	1
5	PLAN SHEET	1
	TOTAL	5

# TOWN OF RIDGELAND



PROPOSED PLANS
FOR
DECORATIVE CROSSWALKS

SC 336 (W. MAIN STREET)
REPLACE DECORATIVE CROSSWALK
AT UNITED STATES POST OFFICE
LOCATED BETWEEN:
S-66 (FLOYD ST) AND S-67 (PERRY ST)

Design Reference for these plans is the: 2021 SCDOT Roadway Design Manual

Design Reference for these plans is the:
2021
AASHTO "A Policy on Geometric Design of Highways and Streets"

X_N/A

3 DAYS BEFORE DIGGING IN SOUTH CAROLINA

**CALL 811** 

SOUTH CAROLINA 811 (SC811)

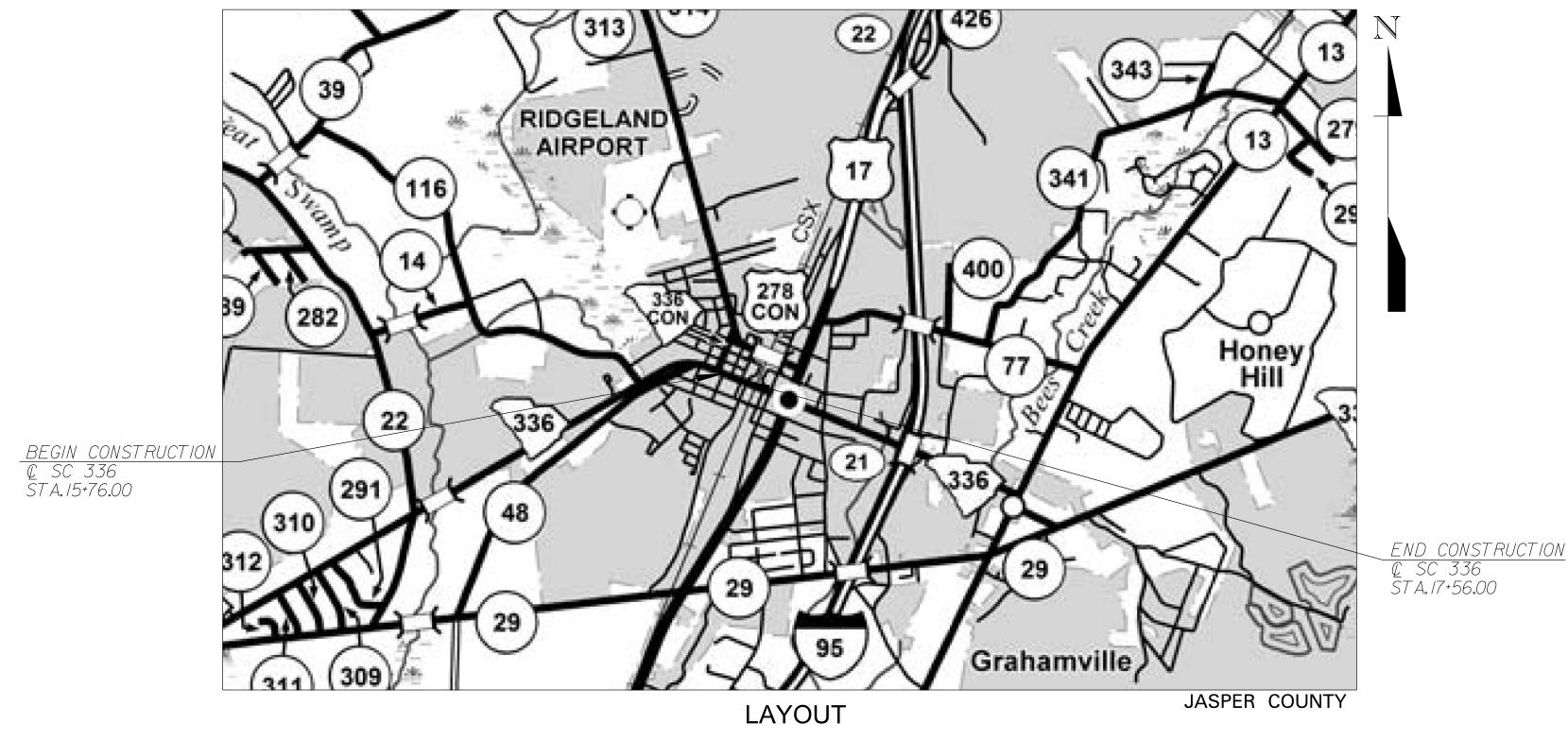
WWW.SC811.COM

ALL UTILITIES MAY NOT BE A MEMBER OF SC811

RAILROAD INVOLVEMENT? YES (NO)

TRAFFIC DATA									
2021	ADT	3,500							
2041	ADT	4,200							
TRU	JCKS _	5 /.							






SCALE 1 INCH = NTS FEET

NET LENGTH OF ROADWAY	SC 336 0.001	SIDE ROADS 0.000	DETOUR 0.000	TOTALS 0.001	MILES
NET LENGTH OF BRIDGES	0.000	0.000	0.000	0.000	MILES
NET LENGTH OF PROJECT	0.001	0.000	0.000	0.001	MILES
LENGTH OF EXCEPTIONS	0.000	0.000	0.000	0.000	MILES
GROSS LENGTH OF PROJECT	0.001	0.000	0.000	0.001	MILES
	Е	QUALITIES IN STATIC	ONING		

NOTE: EXCEPT AS MAY OTHERWISE BE SPECIFIED ON THE PLANS OR IN THE SPECIAL PROVISIONS, ALL MATERIALS AND WORKMANSHIP ON THIS PROJECT SHALL CONFORM TO THE SOUTH CAROLINA DEPARTMENT OF TRANSPORTATION STANDARD SPECIFICATIONS FOR HIGHWAY CONSTRUCTION (2007 EDITION) AND THE STANDARD DRAWINGS FOR ROAD CONSTRUCTION IN EFFECT AT THE TIME OF LETTING.

NONE



## CONSTRUCTION PLANS

SHEET TOTAL SHEETS

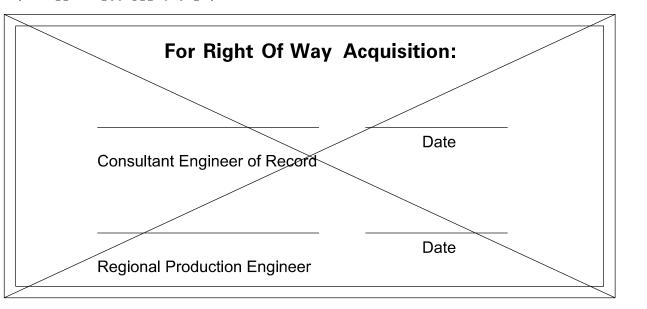
1 5


Hydraulic Design Reference for these plans is the:
2009
Edition of SCDOT's "Requirements for Hydraulic Design Studies"

NPDES F	PERMIT INFORM	IATION
Disturbed Are	ea =N/A	Acre(s)
Project Area =	= 0.002	Acre(s)
Approxir	mate Location of	Roadway is
Begin		
Latitude	32° 28'	55" N
Longitude	80° 59'	
End Latitude Longitude	32° 28' 80° 59'	
Hydrau	ulic and NPDES D	Design
	والليام المناسبين	
	provided by:	
	provided by:	
Designs r		from the

		CONSTR INITIAL	
RPG - ROAD			
RPG - HYDROLOGY		,	
RPG - STRUCTURES			
RPG - GEOTECHNICAL			
PRECONSTRUCTION SUPPORT - ROAD			
PRECONSTRUCTION SUPPORT - STRUCTURES			
RPG - DESIGN MANAGER			
RPG - PROGRAM MANAGER			

THE INITIALS ABOVE DO NOT RELIEVE THE ENGINEER OF RECORD OF THE RESPONSIBILITY TO DESIGN THIS PROJECT IN ACCORDANCE WITH ALL APPLICABLE CRITERIA.





# SUMMARY OF ESTIMATED QUANTITIES

ITEMANO	DAVITEU .	OUANTTY/	DAYLINIT	(TEM NO	DAVITEM	OHANITITY	DAYUMIT
ITEM NO.	PAY ITEM	QUANTITY	PAY UNIT	ITEM NO.	PAY ITEM	QUANTITY	PAY UNIT
1031000	MOBILIZATION (5% OF TOTAL)	1.	LS				1 2 2 2 2
1050800	CONST. STAKES, LINES & GRADES	1	LS				
1071000	TRAFFIC CONTROL	1	LS				
1090200	AS-BUILT CONSTRUCTION PLANS	11	LS				
4011004	LIQUID ASPHALT BINDER PG64-22	0.6	TON				
4030340	HOT MIX ASPHALT SURFACE COURSE TYPE C	10	TON				
		96	SY				
4039003	ASPHALT PAVEMENT TEXTURING - BRICK/BRICK	+					
6020005	PERM. CONS SIGNS (GRND MOUNTED)	248	SF				
6250015	8" WHITE SOLID LINES F.D. PAINT	158	LF				
6271015	8" WHITE SOLID LINES THERMO 125 MIL	158	LF				
6510105	FLAT SHEET, TYPE III, FIXED SIZE	46	SF				
6531210	U-SECTION POST FOR SIGN SUPPORTS 3P	60	LF				
SP1	R1-6 DOUBLE-SIDED SIGNS W/ FLEXIBLE DELINEATOR POST - IN-STREET	2	EA				
0. 1	IN TOPOGRAP OF THE	· -					
		-					
	<del></del>				<del>_</del>		
			-				
			+				
	<del> </del>		_				
			_				
			-				_
		+	+				+
							_
							1
			-				+
	<u> </u>	<u> </u>			<u> </u>		







4				
3				TOWN OF RIDGELAND
2				
1	JLB	7/19/22	REVISED QUANTITIES FOR TWO CROSSWALKS	SUMMARY OF ESTIMATED QUANTITIES
REV. NO.	ВҮ	DATE	DESCRIPTION OF REVISION	SC 336 (W MAIN ST) DECORATIVE CROSSWALKS
DGN.	DATE			
R/W	DATE			
CHK	DATE			SCALE = NTS

# TYPICAL SECTION OF IMPROVEMENT TOWN OF RIDGELAND, SC

CONSTRUCTION PLANS

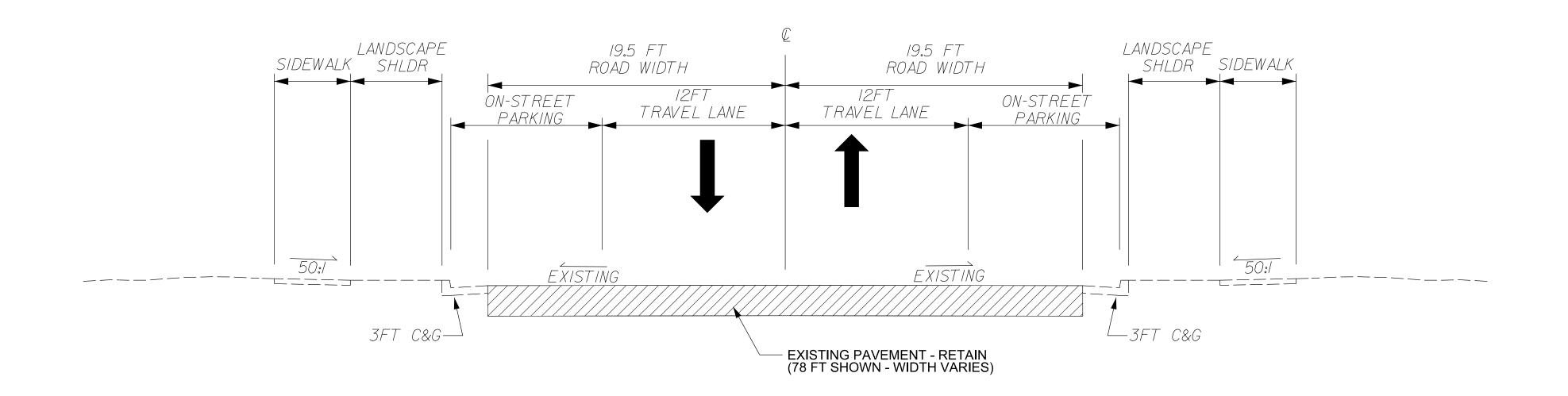
FED. ROAD DIV.NO.	STATE	COUNTY	PROJECT ID	ROUTE NO.	SHEET NO.
3	S.C.	JASPER	N/A	SC 336	3

NOTES:

1. THE TYPICAL SECTION IS SHOWN FOR GENERAL WIDTHS AND THE OVERALL WIDTH VARIES BASED ON FIELD MEASUREMENTS.


2. SCDOT RECENTLY RESURFACED THE ROAD. THE CONTRACTOR SHALL BE RESPONSIBLE FOR INSTALLING RAISED STAMPED DECORATIVE CROSSWALKS FROM EDGE OF PAVEMENT TO EDGE OF PAVEMENT AS SHOWN ON THE PLAN SHEET.

3. RESURFACING IS NOT INCLUDED WITHIN THIS CONTRACTOR, HOWEVER SHOULD THE SURFACE COURSE BE DAMAGED, THE CONTRACTOR IS RESPONSIBLE FOR MILLING AND RESURFACING THE DAMAGED AREA.



SC 336 (W.MAIN STREET)





PAVEMENT DESIGN	RTE. FUNCTIONAL CLASSIFICATION	ROAD GROUP	DESIGN	FROM STA.	TO STA.	4				
TATE OF THE PARTY	+ +	GROUP	SPEED			3				
	SC 336 URBAN - MAJOR COLLECTOR		30 MPH	15+76.00	17+40.00	2				
						1	JLB	7/19/22	REVISED END STATION AND NOTE 2	
APPROVED BY						REV. NO.	BY	DATE	DESCRIPTION OF REVISION	
						DGN.	DATE			
DATE						R/W	DATE			
DATE						CUIV	DATE			

TOWN OF RIDGELAND

TYPICAL SECTION
SC 336 (W. MAIN STREET)
STA. 15+76.00 - STA. 17+56.00

SCALE 1"= NTS

# TOWN OF RIDGELAND SOUTH CAROLINA

# 

ED. ROAD DIV.NO. STATE COUNTY ROAD NAME ROUTE NO. NO.

3 S.C. JASPER W. MAIN ST 336 4

## **GENERAL NOTES**

THE TOWN OF RIDGELAND ADMINISTRATOR MUST SPECIFICALLY AUTHORIZE CHANGES INVOLVING INCREASED COST OF PROJECT OR CHANGES IN ALIGNMENT. THE CONSTRUCTION PROJECT MANAGER IS PERMITTED UNDER THE DIRECTION OF THE ADMINISTRATOR TO AUTHORIZE MINOR ALTERATIONS NOT IN CONFLICT WITH THE STANDARD PRACTICES OF THE TOWN. FORWARD INFORMATION ON ANY PROPOSED CHANGES IN ALIGNMENT TO THE ADMINISTRATOR AS SOON AS POSSIBLE.

THE SC 336 (W. MAIN ST) RAISED DECORATIVE CROSSWALKS SHALL BE CONSTRUCTED IN ACCORDANCE WITH SCDOT STANDARD DRAWINGS FOR ROAD CONSTRUCTION, 2007 STANDARD SPECIFICATIONS FOR HIGHWAY CONSTRUCTION, SPECIAL PROVISIONS, AND ANY PERTINENT SUPPLEMENTAL TECHNICAL SPECIFICATIONS.

SCDOT SUPPLEMENTAL TECHNICAL SPECIFICATIONS LOCATED AT https://www.scdot.org/business/road-technical-specs.aspx

SCDOT STANDARD DRAWINGS LOCATED AT https://www.scdot.org/business/standard-drawings.aspx

SCDOT 2007 STANDARD SPECIFICATIONS FOR HIGHWAY CONSTRUCTION LOCATED AT https://www.scdot.org/business/pdf/2007\_full\_specbook.pdf

#### 1. PROJECT DESCRIPTION

CONSTRUCTION OF THE SC 336 (W. MAIN ST) RAISED DECORATIVES CROSSWALK INCLUDES INSTALLATION OF ASPHALT PAVEMENT TEXTURING FOR TWO LOCATIONS, NEW SIGNAGE AND CROSSWALK PAVEMENT MARKINGS, TWO IN-STREET PAVEMENT SIGNS, AND TRAFFIC CONTROL.

#### 2. UTILITIES

THE UTILITIES HAVE NOT BEEN LOCATED NOR SHOWN ON THE PLANS. IT IS THEREFORE THE CONTRACTOR'S RESPONSIBILITY TO CONTACT THE UTILITIES TO HAVE THEM LOCATED PRIOR TO INSTALLATION OF SIGNS.

#### 3. CLEARING & GRUBBING WITHIN ROADWAY

NO CLEARING & GRUBBING IS ANTICIPATED WITH THIS PROJECT.

#### 4. SIGNS

ALL EXISTING ROAD SIGNS SHALL BE RETAINED. THE NEW SIGNS SHALL BE PLACED IN ACCORDANCE WITH THE MANUAL ON UNIFORM TRAFFIC CONTROL DEVICES AND MANUFACTURER'S REQUIREMENTS. NEW SIGNS AND POSTS WILL BE PAID FOR PER SQUARE FOOT OF SIGN INSTALLED AND EACH FOR SUPPORT POSTS AS NOTED ON THE CONSTRUCTION PLANS. THE NEW IN-STREET SIGNS WILL BE PAID AS EACH FOR THE SIGNS, POSTS, AND IN-STREET MOUNTS AS NOTED ON THE CONSTRUCTION PLANS.

#### 5. STRIPING

EXISTING STRIPING SHALL REMAIN. CONTRACTOR WILL REPLACE STRIPING REMOVED OR DAMAGED DURING CONSTRUCTION PER EXISTING CONDITIONS AND SCDOT STANDARDS AT CONTRACTOR'S EXPENSE. NEW STRIPING IS SHOWN FOR THE RAISED DECORATIVE CROSSWALKS.

#### 6. TRAFFIC CONTROL

THE CONTROCTOR SHALL FURNISH, INSTALL, AND MAINTAIN ALL NECESSARY PROVISIONS FOR TRAFFIC CONTROL FOR THE DURATION OF THE PROJECT. THESE PROVISIONS, AS IN EACH CASE IF APPLICABLE, WILL CONFORM TO THE REQUIREMENTS CONTAINED IN THE SCDOT STANDARD SPECIFICATIONS STANDARD DRAWINGS, SUPPLEMENTAL SPECIFICATIONS, SPECIAL PROVISIONS, THE FEDERAL HIGHWAY ADMINISTRATION MANUAL ON UNIFORM TRAFFIC CONTROL DEVICES. AND AS DIRECTED BY THE ENGINEER.

THE LUMP SUM COST FOR TRAFFIC CONTROL SHALL INCLUDE ALL WORK AS DIRECTED ABOVE. THIS LUMP SUM COST SHALL INCLUDE TEMPORARY CONSTRUCTION SIGNS, BARRICADES, DRUMS, CONES, LIGHTS, AND OTHER ITEMS AS REQUIRED TO COMPLETE THIS WORK.

7. ANY FIELD CHANGES WITHIN CITY RIGHT-OF-WAY OR CHANGES THAT WOULD IMPACT CITY RIGHT-OF-WAY WILL REQUIRE CITY APPROVAL PRIOR TO CHANGES BEING IMPLEMENTED IN THE FIELD.

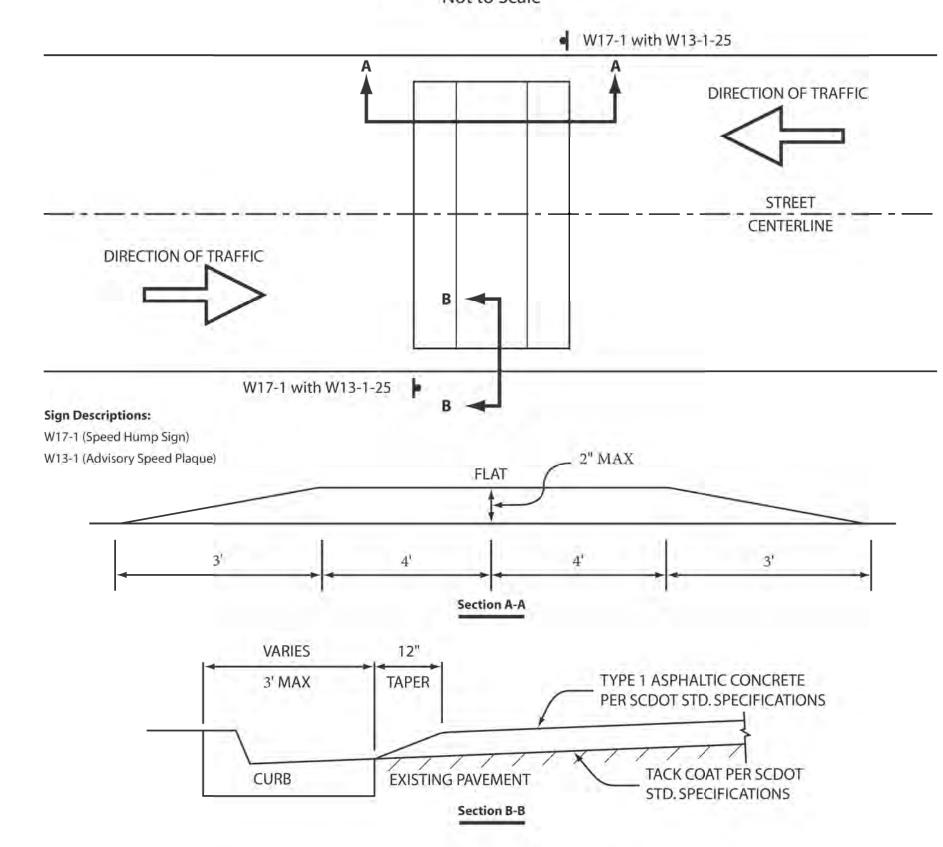
## 8. SURVEY

SURVEY HAS NOT BEEN PERFORMED. THE DECORATIVE CROSSWALKS ARE SHOWN BASED ON THE AERIAL IMAGERY AND FIELD MEASUREMENTS. THE CONTRACTOR SHALL VERIFY THE MEASUREMENTS SHOWN ON THE PLANS AND IMMEDIATELY NOTIFY THE ENGINEER OF ANY DISCREPANCIES.

9. NO CONSTRUCTION DEBRIS SHALL BE BURIED OR BURNED ONSITE. PROPERLY DISPOSE OF DEMOLITION DEBRIS AND WASTE MATERIAL IN ACCORDANCE WITH ALL REGULATIONS.

### **Construction Detail**


Not to Scale



## FLAT-TOPPED SPEED HUMP

DATE







4				
3				
2				
1	JLB	7/19/22	NOTES REVISED FOR TWO CROSSWALKS & DETAIL UPDATED	
REV. NO.	BY	DATE	DESCRIPTION OF REVISION	
DGN	DATE			
R/W	DATE			

TOWN OF RIDGELAND

GENERAL NOTES SC 336 (W. MAIN ST DECORATIVE CROSSWALKS

SCALE 1"= 20'

ALE: N TABLE: OT DRIVER: E: 19/2022

0 20 40 60 80



**1** (803) 513-3777

SCALE 1"= 20'

\$SCALE\$
\$PENTBLL\$
\$PLTDRVL\$
\$FILEL\$
\$TIME\$